city, town

Cheyenne

**United States Department of the Interior National Park Service** 

### **National Register of Historic Places Inventory—Nomination Form**

See instructions in How to Complete National Register Forms

For NPS use only received DEC 10 1987 date entered

JAN - 7 1988 Type all entries—complete applicable sections Name historic Chicago and Northwestern Railroad Depot Powder River Train Station and or common Location street & number \_\_\_ not for publication 35231 West Dakota Avenue Powder River (Unincorporated) vicinity of city, town Wyoming state code county Natrona code 025 056 Classification **Ownership** Status Category **Present Use** \_\_ public \_\_ occupled \_ agriculture \_ district \_\_ museum  $\underline{x}$  bullding(s) \_x\_ private \_X\_ unoccupied \_ commercial park \_\_ structure \_ both work in progress educational \_ private residence \_\_\_\_ site **Public Acquisition** Accessible \_ entertainment \_ religious \_\_ object N/A in process \_ yes: restricted \_ government scientific N/A being considered \_x\_ yes: unrestricted \_ industrial . transportation x other: Vacant military no **Owner of Property** Bud Galbreath name street & number P.O. Box 82 vicinity of city, town Powder River **Location of Legal Description** courthouse, registry of deeds, etc. County Clerk's Office, Natrona County Courthouse 200 North Center street & number Wyoming Casper state city, town **Representation in Existing Surveys** Wyoming Recreation Commission has this property been determined eligible? county \_X\_ local date 1978 federal \_x\_ state State Historic Preservation Office depository for survey records

state

Wyoming

### 7. Description

Condition  excellent deteriorated good ruins fair unexposed	Check one unaltered _X_ altered	Check one _X_ original site moved date N/A
---	---------------------------------	--

#### Describe the present and original (if known) physical appearance

Powder River is an rural community of low profile buildings, log cabins, and mobile homes. Populated by less than 100 people, it is located atop a windswept and barren plain in desolate central Wyoming. Dominating the open landscape of Powder River is the Chicago and Northwestern Railroad Station, a simple one-story rectangular building with a projection on the south elevation. Twenty-two feet wide and eighty feet long, the station has eight bays. The front-facing wing is four feet by fifteen feet. One of the two interior chimneys, located on the ridge of the roof, has a corbelled cap. The corbelled cap on the second chimney has been lost to deterioration. The intersecting gable roof is covered with wood shingles. The open eaves are finished with tongue and groove soffits and bracketed cornices. Simple molding decorates the eave fascia.

The station, which was constructed in 1910 by employees of the Chicago and Northwestern Railroad, is of a frame construction with novelty siding and boxed corners. On the facade there are two double-hung two-over-two windows and a pair of double-hung two-over-two windows. The freight door, a 5'11" sliding door with angled siding and an overhead seven light transom window, is located on the western end of the facade. The door to the passenger area has four panels and one transom window. The door to the station master's living quarters has four horizontal panels and one light. There are double-hung windows on the west and east elevations of the wing. On the east elevation, there were three double hung windows, two-over-two, but the bathroom addition, which was probably constructed in the early 1970's, used the southern most window as an entrance. Four double hung sash windows and one four panel door with transom are placed on the rear (north) elevation. The west elevation displays the station sign "Powder River."

The foundation is wood pole, and the exterior siding covers the structure to ground level. The station platform adjoining the facade is red brick laid in a stretcher pattern/bond.

The central and western portion of the station houses the ticket office, waiting room, and freight storage area. The interior of the public portion, which is virtually unchanged, is covered with grooved wood paneling. The doors have symmetrically molded trim with corner blocks. The eastern portion of the station housed the station master. The interior of the master's quarters have undergone some change, primarily the addition of a bathroom.

Although the fairly recent addition of a bathroom has removed a window on the east elevation, the integrity of the exterior has not been seriously affected by the addition. The addition could be dismantled without further injury to the structure.

The privy is still located on the property, and is frame with novelty siding and boxed corners. The gable roof has wood shingles. The doors are composed of vertical slabs.

The other outbuilding is a wood frame garage/stable with gable roof and novelty siding with boxed corners and is non-contributing.

Located a few feet north of the old Chicago and Northwestern track and surrounded by sagebrush and western grasses, the station retains a high degree of integrity of setting, design, location, materials, and workmanship. Even with the small addition on the east end, the station, which has not undergone any other alterations, strongly conveys a sense of its time and place.

### 8. Significance

Period prehistoric 1400–1499 1500–1599 1600–1699 1700–1799 1800–1899 _X 1900–	Areas of Significance—C archeology-prehistoric agriculture architecture art commerce communications		law literature military music nt philosophy	e religion science sculpture social/ humanitarian theater transportation
		invention		other (specify)
Specific dates	1910	Builder/Architect Chi	icago and Northwesterr	n Railroad

#### Statement of Significance (in one paragraph)

Wyoming is a sparsely populated state and was one of the last to be settled. Wyoming, the railroad, rather than the stage coach or covered wagon, brought most settlers to their homes. The Powder River Railroad Station is representative of the primary influence of the Chicago and Northwestern Railroad (C&NW) in the settlement of central Wyoming. The C&NW, the first railroad in the area, provided accessible shipping points for a new and growing sheep industry, induced homesteaders to settle along its line, brought new towns to central Wyoming, and carried goods to the growing settlements at its stations. Until the railroad was constructed, significant growth and development did not occur in northwestern Natrona County, a harsh, isolated region of Wyoming. Natrona County, C&NW only built two stations - a brick station in the City of Casper and this smaller wood structure on the plains at Powder River. Although unaltered, the Casper station is now surrounded by glass and aluminum retail buildings and almost hidden from public view. In contrast, the Powder River station retains integrity of setting, design, location, materials, workmanship, feeling, and association. The Powder River station was the focal point of commerce in Powder River and served as the post office and telegraph office as well as the passenger and freight depot. With the loss by fire of the Big Horn Hotel, which was on the National Register of Historic Places, the Powder River depot is the only remaining substantial public building in northwest The station symbolizes the small agricultural communities that were Natrona County. nurtured by the railroad in central Wyoming and, for the most part, are now gone.

SEE ADDENDUM.


## 9. Major Bibliographical References

SEE ADDENDUM

10. Geographical Data	·		
Acreage of nominated property0.74 acres  Quadrangle namePowder River  UT M References	Quadrangle scale 1:24000		
A 113 338160 476636360  Zone Easting Northing	B 1 3 3 8 2 3 0 4 7 6 6 3 4 0 2 Northing		
C 1,3 3,82,3,0 4,76,62,9,7  E	<ul> <li>р [1,3] [3 [3 [3 [4 [6 [0]] 4 [7 [6 [6 [3 [1 [7]]]</li> <li>F [</li></ul>		
Verbal boundary description and justification  SEE ADDENDUM			
List all states and counties for properties overlapp			
MOG APPLICANTO	county N/A code N/A		
11. Form Prepared By	county N/A code N/A		
name/titie Renee R. Magee, Historic Preserva  organization Natrona County Planning Office  street & number P.O. Box 610	date December 22, 1986  telephone (307) 235-9435		
city or town Mills	state Wyoming		
12. State Historic Preserv	vation Officer Certification		
The evaluated significance of this property within the state	is:		
title SHPU	date /2-3-87		
For NPS use only I hereby certify that this property is included in the Na Lillaury Symmetry	Access date 1-7-88		
Keeper of the National Register	data		
Attest: Chief of Registration	date		

## **United States Department of the Interior**National Park Service

# National Register of Historic Places Inventory—Nomination Form



Continuation sheet

C&NW Railroad Depot

Item number

8

Page

**ie** 1

As the Union Pacific Railroad was the impetus for settlement of southern Wyoming in the 1860's, the 145 mile spur of the Chicago and Northwestern through central Wyoming from Casper to Lander was the impetus for settlement of northwest Natrona County and central and eastern Fremont County. The Chicago and Northwestern, with its steam engines hauling freight and passengers, provided efficient transportation, maintained wells and reservoirs necessary in a region where there was little available surface water, and formed the nucleus for agricultural settlements.

Until the Chicago and Northwestern commenced construction from Casper to Lander in the summer of 1905, only stage stations and the nomadic sheep industry, which adapted easier than cattle to a semi-arid region with less than 15 inches of rainfall annually, represented frontier settlement in northwest Natrona County. The majority of those who ranged sheep in northwest Natrona County had their main headquarters in Casper, the 1888 terminus of the Chicago and Northwestern, and traveled one to three days on horseback or buggy to check on their herders and sheep.

Only one of these stage stations in northwest Natrona County grew significantly prior to the coming of the railroad. Wolton was established on the edge of a reservoir constructed in 1896 by the Chicago and Northwestern Railroad. With a supply of water created by the railroad, a store and post office were established. Later an eatery and road ranch were constructed of log. One of the largest machine sheep-shearing plants in the west was built at Wolton. In 1900, Wolton's population was 69, according to the U. S. Census.

In June, 1905, the Chicago and Northwestern awarded the contract for construction of its spur, the first railway to serve central Wyoming. In December, 1905, the first live-stock shipment was made over the spur, still under construction, by Bert Orchard and Patrick Sullivan. It was fitting that Patrick Sullivan, an Irish immigrant, should be one of the first to use Chicago and Northwestern's services. His was one of the first sheep operations in central Wyoming, and his Irish charm and wit was to dominate local and State politics until his death in 1935.


A few months before construction began, the U. S. Congress opened slightly less than one and one-half million acres of Wind River Reservation, located primarily in the 145 mile stretch between Casper and Lander, to settlement and entry under the Homestead Act. The official opening of the Reservation to filings was to be August, 1906. 10,559 persons registered to apply for homestead entries on the reservation, and 7,420 were given the right to draw for 1,600 available homesteads. The Chicago and Northwestern promised prospective homesteaders that its line was to be in operation by August, 1906, to transport them to their filings. In July, 1906, the Chicago and Northwestern brought a flood of land-hungry people to Shoshoni, a new town platted at its railhead, and in that summer, "a canvas town, somewhat reminiscent of Union Pacific hell-on-wheels communities" of the 1860's in Wyoming.

OMB No. 1024-0018 Expires 10-31-87

NPS Form 10-900-a

#### **United States Department of the Interior National Park Service**

### **National Register of Historic Places Inventory—Nomination Form**



Continuation sheet

C&NW Railroad Depot

Item number

8

Page

2

Soon after the Chicago and Northwestern promoted the development of the new town Shoshoni, it turned its attention to a new community to be named Riverton, also platted From a tent town in the winter of 1906, Riverton was to become the most populous community in central Wyoming.

Most of the settlement spurred by the Chicago and Northwestern was less dramatic than Shoshoni and Riverton and the opening of the Wind River Reservation. conducted a well-advertised campaign to settle the region through which it built its line, and its campaigns coincided with changes in federal homestead laws which in 1909 doubled the free land available for a homestead entry, and in 1912 reduced the residency requirement from five to three years. In 1916, Congress authorized the Stock Raising Homestead, which made grazing homesteads of 640 acres available. 1919-1920, the State of Wyoming encouraged "sodbusters" to settle in the drier regions of the State. State publications attested that, in most years, it was possible to successfully dry land farm in a semi-arid region where rainfall was less than 15 inches per year.

The dependable and efficient transportation provided by the Chicago and Northwestern railroad, when complemented by more liberal homestead laws and State encouragement of dry land farming, generated agricultural settlements along the right-of-way in northwest Natrona County. In 1917, Bucknum listed its population as 18, and Waltman, 14, and Powder River had a post office and train station. By 1924, Bucknum claimed a population of 25, Powder River 45, and Waltman, 50. Schools were established at Bucknum, Waltman, Natrona, Powder River, and Hiland, all depots, by 1922. From 1918 to 1930, Natrona grew from one or two families to 42 with an elementary school and two year high school. Until the late 1930's, when the State Highway connecting Lander and Casper was improved and oiled, the railroad was the center of community and agricultural life.

As the truck and auto became more dependable, and the roads were improved, the importance of the Chicago and Northwestern to the livestock industry diminished. World War II, the Chicago and Northwestern was authorized by the Interstate Commerce Commission to abandon 87 miles of line in northwestern Natrona County west of Casper, and the last train to run on these tracks was in late 1943. The abandoned line was removed, and the steel rails salvaged for the War effort. The small settlements along the former bed began to slowly die. Settlers sold out, schools closed, and even the buildings, considered a valuable resource in a semi-arid region with few natural building materials, were removed.


The only substantially unaltered structure of the Chicago and Northwestern Railroad remaining in rural Natrona County is the Powder River station. construction of the railway which opened central Wyoming to settlement and dictated the settlement pattern of a large portion of the State.

NPS Form 10-900-a

OMB No. 1024-0018 Expires 10-31-87

## **United States Department of the Interior**National Park Service

# National Register of Historic Places Inventory—Nomination Form



Continuation sheet

C&NW Railroad Depot

Item number

8

Page

3

The Powder River train station was also the center of commerce for the small western community of Powder River. In the 1920's, when the settlements along the Chicago and Northwestern railroad were at their height in growth and importance, the train station housed the post office and the telegraph office as well as train operations:

. . . Clarence McMillan, the Chicago and Northwestern rail agent, at Powder River, . . . Not only he was the railroad agent but also he was the postmaster, the American Express agent, and the Western Union telegraph agent. At the railway depot at Powder River you could mail a letter, purchase a book of stamps or a Postal Money Order, send a telegram, or express a package, as well as buy a train ticket or order a string of box cars to ship cattle or sheep .

The railroad, with daily trains east and west, was the most dependable link to the rest of the County and State. Its stations, especially the Powder River station, were the center of the agricultural communities it served for almost forty years.

#### FOOTNOTES

<sup>&</sup>lt;sup>1</sup>Moekler, <u>Natrona County</u>, pp. 234-5.

<sup>&</sup>lt;sup>2</sup>Natrona County Tribune, August 10, 1905, p. 1


<sup>&</sup>lt;sup>3</sup>Larson, <u>History of Wyoming</u>, p. 361

<sup>&</sup>lt;sup>4</sup>John Galushi with Vera Saben, "Remember the Homesteaders?", <u>Casper Magazine</u> (April-May, 1981), p. 19

OMB No. 1024-0018 Expires 10-31-87

## **United States Department of the Interior**National Park Service

# National Register of Historic Places Inventory—Nomination Form



Continuation sheet

C&NW Railroad Depot

Item number

9

Page

Casper Tribune. April 9, 1935.

City and County Directory, Natrona County. Salt Lake City: R. L. Polk and Company, 1917.

City and County Directory. Salt Lake City: R. L. Polk and Company, 1924.

City and County Directory. Salt Lake City: R. L. Polk and Company, 1945.

Galushi, John with Sabin, Vera. "Remember the Homesteaders?" <u>Casper</u> Magazine, (April-May, 1981), 17-22.

Larson, T. A. <u>History of Wyoming</u>. 2nd ed. Laramie, Wyoming: University of Wyoming, 1983.

Larson, T. A. Wyoming's War Years, 1941-1945. Laramie, Wyoming: University of Wyoming, 1954.

Moekler, Alfred James. <u>History of Natrona County, Wyoming, 1888-1922</u>. Chicago: The Lakeside Press, 1923.


Natrona County Tribune. August 10, 1905.

Natrona County Tribune. December 14, 1905.

Wentworth, Edward N. America's Sheep Trails. Ames: Iowa State College Press, 1948.

## **United States Department of the Interior National Park Service**

# National Register of Historic Places Inventory—Nomination Form



Continuation sheet

C & NW Railroad Depot

Item number

10

Page

In the immediate vicinity of the depot, there has been no new construction, leaving the original Chicago and Northwestern right-of-way vacant except for the depot and related structures. Although the Chicago and Northwestern track was removed during World War II, one spur remains south of the station and this spur is included within the boundaries.

The boundary begins at the intersection (Point A) of the eastern edge of the traveled way of County Road 106 with the southern edge of the traveled way of Dakota Avenue. The boundary extends along the southern edge of the traveled way of Dakota Avenue 230 east (Point B), then extends south 140 feet to an arbitrary point approximately 12 feet south of the railroad spur (Point C), and then runs west 230 feet to the eastern edge of the traveled way of County Road 106 (Point D) and turns north 140 feet to the point of beginning.

This boundary encompasses the contributing historic resources as well as the foundations and remnants of the water tank and roughly follows the historic boundaries of the land use of the depot.